

2200 Peachtree Rd NW, Atlanta, Georgia, 30309 Ring: 1 mile radius

Prepared by Esri

Latitude: 33.81408 Longitude: -84.39246

Summary		Census	2010	Census 20	020	2024	L .	2029
Population		1	3,769	16,	307	17,610	)	17,922
Households			7,934	8,	970	9,658	3	10,031
Families			2,691	3,	449	3,641		3,761
Average Household Size			1.72	1	.80	1.81	L	1.77
Owner Occupied Housing Units			3,896	4,	640	5,143	3	5,501
Renter Occupied Housing Units			4,038	4,	330	4,515	5	4,529
Median Age			35.8	3	36.2	36.9	)	38.6
Trends: 2024-2029 Annual Rate			Area			State		National
Population			0.35%			0.61%		0.38%
Households			0.76%			0.86%		0.64%
Families			0.65%			0.75%		0.56%
Owner HHs			1.35%			1.32%		0.97%
Median Household Income			3.50%			3.20%		2.95%
						2024		2029
Households by Income				N	umber	Percent	Number	Percent
<\$15,000					498	5.2%	355	3.5%
\$15,000 - \$24,999					115	1.2%	68	0.7%
\$25,000 - \$34,999					408	4.2%	219	2.2%
\$35,000 - \$49,999					541	5.6%	330	3.3%
\$50,000 - \$74,999					1,164	12.1%	1,017	10.1%
\$75,000 - \$99,999					1,110	11.5%	1,133	11.3%
\$100,000 - \$149,999					1,439	14.9%	1,682	16.8%
\$150,000 - \$199,999					1,216	12.6%	1,562	15.6%
\$200,000+					3,166	32.8%	3,664	36.5%
Medice Household Teacher				<b></b>			+1 FF 000	
Median Household Income					30,593		\$155,093	
Average Household Income Per Capita Income					94,607		\$222,719	
	C	ensus 2010	Cer	پر 1sus 2020	05,804	2024	\$123,552	2029
Population by Age	Number	Percent	Number	Percent	Number		Number	Percent
0 - 4	634	4.6%	742	4.6%	779		752	4.2%
5 - 9	500	3.6%	563	3.5%	645		636	3.5%
10 - 14	405	2.9%	517	3.2%	541		625	3.5%
15 - 19	304	2.2%	514	3.2%	550		579	3.2%
20 - 24	1,235	9.0%	1,257	7.7%	1,147		1,066	5.9%
25 - 34	3,622	26.3%	4,249	26.1%	4,573		4,118	23.0%
35 - 44	2,208	16.0%	2,298	14.1%	2,634		2,910	16.2%
45 - 54	1,695	12.3%	1,769	10.8%	1,832		2,020	11.3%
55 - 64	1,551	11.3%	1,825	11.2%	1,916		1,818	10.1%
65 - 74	948	6.9%	1,471	9.0%	1,592		1,686	9.4%
75 - 84	418	3.0%	874	5.4%	1,123		1,346	7.5%
85+	250	1.8%	227	1.4%	277		369	2.1%
		ensus 2010		nsus 2020		2024		2029
Race and Ethnicity	Number	Percent	Number	Percent	Number		Number	Percent
White Alone	10,760	78.1%	12,009	73.6%	12,699		12,508	69.8%
Black Alone	2,046	14.9%	2,057	12.6%	2,315		2,517	14.0%
American Indian Alone	, 32	0.2%	28	0.2%	, 30		, 31	0.2%
Asian Alone	456	3.3%	718	4.4%	847		972	5.4%
Pacific Islander Alone	6	0.0%	7	0.0%	7		7	0.0%
Some Other Race Alone	187	1.4%	338	2.1%	387	2.2%	427	2.4%
Two or More Races	282	2.0%	1,149	7.0%	1,324		1,459	8.1%
Hispanic Origin (Any Race)	574	4.2%	1,000	6.1%	1,123	6.4%	1,241	6.9%
Data Note: Income is expressed in current doll	ars.							

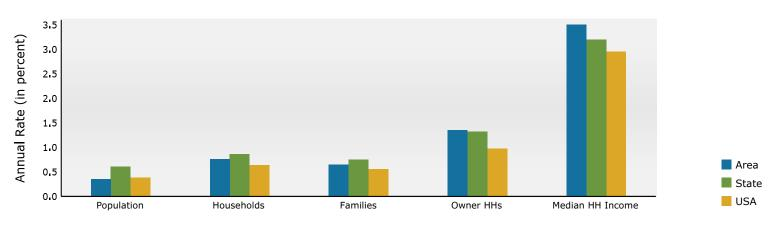


2200 Peachtree Rd NW, Atlanta, Georgia, 30309 Ring: 1 mile radius

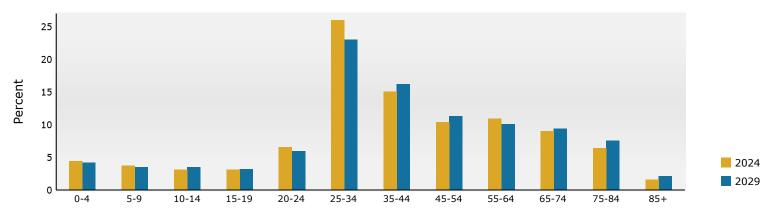
### Prepared by Esri

Latitude: 33.81408 Longitude: -84.39246

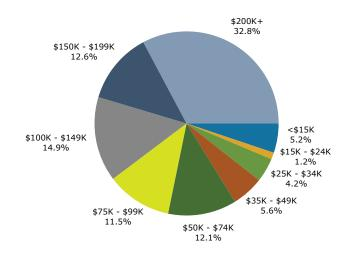
#### Trends 2024-2029



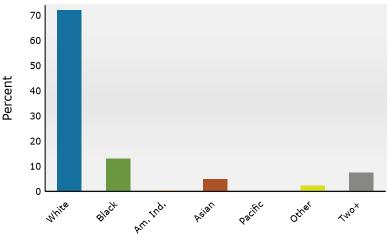
Population by Age



2024 Household Income



2024 Population by Race



2024 Percent Hispanic Origin:6.4%



2200 Peachtree Rd NW, Atlanta, Georgia, 30309 Ring: 3 mile radius

Prepared by Esri

Latitude: 33.81408 Longitude: -84.39246

•					~~			2020
Summary		Census 2		Census 20		2024		2029
Population			,424	159,1		168,177		178,050
Households			2,433	84,7		91,517		99,876
Families		19	9,700	27,9		28,924		30,988
Average Household Size			1.80		77	1.75		1.70
Owner Occupied Housing Units			3,694	33,9		37,653		39,603
Renter Occupied Housing Units		33	3,739	50,7		53,864		60,273
Median Age			32.2	32	2.3	32.9	1	34.2
Trends: 2024-2029 Annual Rate	e		Area			State		National
Population			1.15%			0.61%		0.38%
Households			1.76%			0.86%		0.64%
Families			1.39%			0.75%		0.56%
Owner HHs			1.01%			1.32%		0.97%
Median Household Income			3.06%			3.20%		2.95%
						2024		2029
Households by Income						Percent	Number	Percent
<\$15,000					6,600	7.2%	4,984	5.0%
\$15,000 - \$24,999					3,031	3.3%	1,927	1.9%
\$25,000 - \$34,999					3,482	3.8%	2,521	2.5%
\$35,000 - \$49,999					5,034	5.5%	4,267	4.3%
\$50,000 - \$74,999					1,523	12.6%	11,180	11.2%
\$75,000 - \$99,999					0,777	11.8%	11,430	11.4%
\$100,000 - \$149,999					6,879	18.4%	19,837	19.9%
\$150,000 - \$199,999					1,425	12.5%	15,364	15.4%
\$200,000+				2	2,766	24.9%	28,367	28.4%
Median Household Income					1,737		\$129,899	
Average Household Income					3,998		\$188,492	
Per Capita Income					9,144		\$105,617	
	Ce	nsus 2010	Cen	sus 2020		2024		2029
Population by Age	Number	Percent	Number	Percent	Number		Number	Percent
0 - 4	5,568	4.6%	5,784	3.6%	6,085	3.6%	6,099	3.4%
5 - 9	4,763	3.9%	5,208	3.3%	5,376	3.2%	5,421	3.0%
10 - 14	3,509	2.9%	5,072	3.2%	4,745		5,288	3.0%
15 - 19	6,432	5.3%	7,001	4.4%	6,833	4.1%	7,111	4.0%
20 - 24	16,712	13.8%	21,484	13.5%	17,844		17,778	10.0%
25 - 34	30,880	25.4%	45,275	28.5%	53,247		51,055	28.7%
35 - 44	19,749	16.3%	22,518	14.2%	25,341	15.1%	30,236	17.0%
45 - 54	13,694	11.3%	17,499	11.0%	17,413	10.4%	19,083	10.7%
55 - 64	10,025	8.3%	14,038	8.8%	14,405	8.6%	15,400	8.6%
65 - 74	5,360	4.4%	9,324	5.9%	9,703	5.8%	11,291	6.3%
75 - 84	2,965	2.4%	4,475	2.8%	5,572	3.3%	7,175	4.0%
85+	1,767	1.5%	1,453	0.9%	1,613	1.0%	2,112	1.2%
	Ce	ensus 2010	Cen	isus 2020		2024		2029
Race and Ethnicity	Number	Percent	Number	Percent	Number	Percent	Number	Percent
White Alone	87,004	71.7%	101,810	64.0%	103,805	61.7%	105,408	59.2%
Black Alone	17,616	14.5%	25,882	16.3%	28,524	17.0%	31,464	17.7%
American Indian Alone	306	0.3%	528	0.3%	560	0.3%	597	0.3%
Asian Alone	8,950	7.4%	13,821	8.7%	16,004	9.5%	18,883	10.6%
Pacific Islander Alone	54	0.0%	86	0.1%	85	0.1%	93	0.1%
Some Other Race Alone	4,471	3.7%	4,941	3.1%	5,613	3.3%	6,233	3.5%
Two or More Races	3,023	2.5%	12,061	7.6%	13,585	8.1%	15,372	8.6%
Hispanic Origin (Any Race)	10,089	8.3%	12,953	8.1%	14,543	8.6%	16,370	9.2%
Data Note: Income is expressed in current do	ollars.							
wata noter meane is expressed in current ut	mar a.							

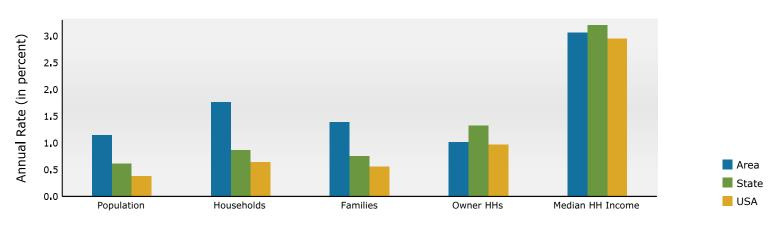


2200 Peachtree Rd NW, Atlanta, Georgia, 30309 Ring: 3 mile radius

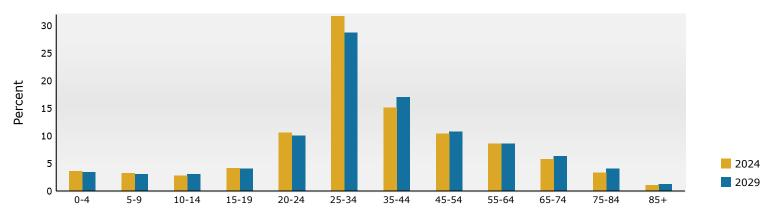
### Prepared by Esri

Latitude: 33.81408 Longitude: -84.39246

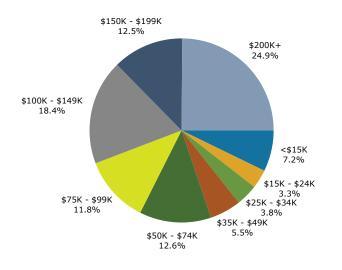
#### Trends 2024-2029



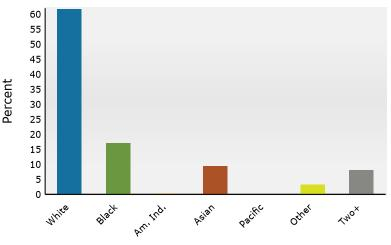
Population by Age



#### 2024 Household Income



2024 Population by Race



2024 Percent Hispanic Origin:8.6%



2200 Peachtree Rd NW, Atlanta, Georgia, 30309 Ring: 5 mile radius

Prepared by Esri

Latitude: 33.81408 Longitude: -84.39246

Summary		Census 2	2010	Census 20	20	2024		2029
Population			,978	366,2		383,380		399,746
Households			,053	176,1		188,331		201,971
Families			,530	64,9		66,566		70,374
Average Household Size			1.95		.90	1.87		1.82
Owner Occupied Housing Units		60	,178	68,8	888	76,459		80,371
Renter Occupied Housing Units			,875	107,2		111,872		121,599
Median Age			31.8		2.3	32.9		34.2
Trends: 2024-2029 Annual Rate	e		Area			State		National
Population			0.84%			0.61%		0.38%
Households			1.41%			0.86%		0.64%
Families			1.12%			0.75%		0.56%
Owner HHs			1.00%			1.32%		0.97%
Median Household Income			2.99%			3.20%		2.95%
						2024		2029
Households by Income				Nu	umber	Percent	Number	Percent
<\$15,000				1	6,888	9.0%	13,801	6.8%
\$15,000 - \$24,999					7,675	4.1%	5,266	2.6%
\$25,000 - \$34,999					7,412	3.9%	5,669	2.8%
\$35,000 - \$49,999				1	1,760	6.2%	10,036	5.0%
\$50,000 - \$74,999				2	4,120	12.8%	23,000	11.4%
\$75,000 - \$99,999				2	0,937	11.1%	22,012	10.9%
\$100,000 - \$149,999				3	3,085	17.6%	38,700	19.2%
\$150,000 - \$199,999				2	1,813	11.6%	28,997	14.4%
\$200,000+				4	4,628	23.7%	54,478	27.0%
Median Household Income					5,720		\$122,485	
Average Household Income					6,886		\$180,113	
Per Capita Income					7,452		\$91,330	
		nsus 2010		sus 2020		2024		2029
Population by Age	Number	Percent	Number	Percent	Number		Number	Percent
0 - 4	16,823	5.6%	15,559	4.2%	16,008		15,895	4.0%
5 - 9	13,483	4.5%	14,328	3.9%	14,437		14,290	3.6%
10 - 14	10,342	3.4%	13,896	3.8%	13,074		14,184	3.5%
15 - 19	19,899	6.6%	20,912	5.7%	20,688		21,452	5.4%
20 - 24 25 - 34	39,497	13.1%	45,565	12.4%	41,121		41,117	10.3%
25 - 54 35 - 44	69,445	23.1%	95,529	26.1%	107,115		100,249	25.1%
45 - 54	46,290	15.4% 11.6%	51,615	14.1% 11.0%	57,649		66,347	16.6% 10.9%
	34,778		40,195		40,375		43,749	8.7%
55 - 64	25,518	8.5%	32,153	8.8%	32,927		34,944	
65 - 74	12,711	4.2%	21,684	5.9%	22,508		25,528	6.4%
75 - 84 85+	7,555	2.5%	10,028 4,778	2.7%	12,391		15,856	4.0%
05+	4,637	1.5% nsus 2010		1.3% Isus 2020	5,085	1.3% <b>2024</b>	6,134	1.5% <b>2029</b>
Race and Ethnicity	Number	Percent	Number	Percent	Number	Percent	Number	Percent
White Alone	179,461	59.6%	203,177	55.5%	204,502	53.3%	204,516	51.2%
Black Alone	81,163	27.0%	94,040	25.7%	102,454	26.7%	109,780	27.5%
American Indian Alone	967	0.3%	1,491	0.4%	1,538	0.4%	1,609	0.4%
Asian Alone	17,004	5.6%	25,470	7.0%	28,829	7.5%	33,241	8.3%
Pacific Islander Alone	17,004	0.0%	184	0.1%	183	0.0%	199	0.0%
Some Other Race Alone	14,412	4.8%	15,125	4.1%	16,281	4.2%	17,536	4.4%
Two or More Races	7,834	2.6%	26,756	7.3%	29,594	7.7%	32,865	8.2%
	,,001	2.570	_0,, 00	, 13 /0	25,554	, , , , , ,	52,005	0.270
Hispanic Origin (Any Race)	30,940	10.3%	34,378	9.4%	37,126	9.7%	40,565	10.1%
			,			21, 15		
Data Note: Income is expressed in current do	mars.							

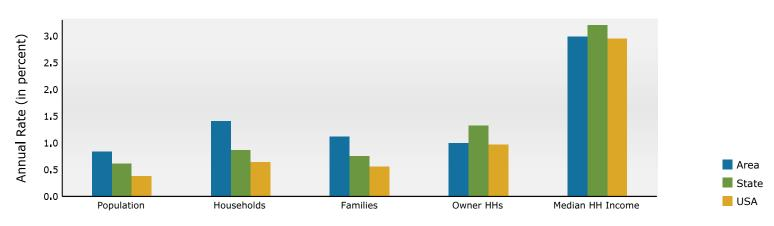


2200 Peachtree Rd NW, Atlanta, Georgia, 30309 Ring: 5 mile radius

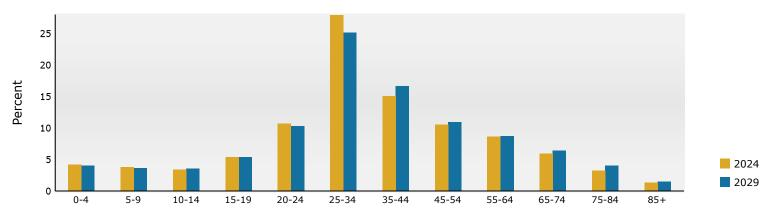
### Prepared by Esri

Latitude: 33.81408 Longitude: -84.39246

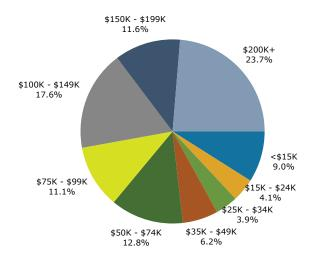
#### Trends 2024-2029



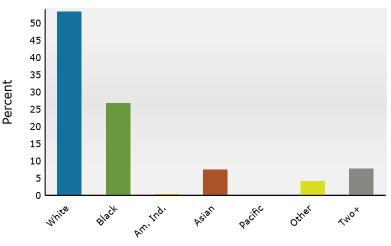
Population by Age



### 2024 Household Income



#### 2024 Population by Race



2024 Percent Hispanic Origin:9.7%